



REGIONAL SPECIALISED METEOROLOGICAL CENTRE-TROPICAL CYCLONES, NEW DELHI TROPICAL CYCLONE ADVISORY BULLETIN NO. 16

FROM: RSMC -TROPICAL CYCLONES, NEW DELHI

TO: STORM WARNING CENTRE, NAYPYI TAW (MYANMAR) STORM WARNING CENTRE, BANGKOK (THAILAND) STORM WARNING CENTRE, COLOMBO (SRILANKA) STORM WARNING CENTRE, DHAKA (BANGLADESH) STORM WARNING CENTRE, KARACHI (PAKISTAN) **METEOROLOGICAL OFFICE, MALE (MALDIVES)** OMAN METEOROLOGICAL DEPARTMENT, MUSCAT (THROUGH RTH JEDDAH) YEMEN METEOROLOGICAL SERVICES, REPUBLIC OF YEMEN (THROUGH RTH JEDDAH) NATIONAL CENTRE FOR METEOROLOGY, UAE (THROUGH RTH JEDDAH) PRESIDENCY OF METEOROLOGY AND ENVIRONMENT, SAUDI ARABIA (THROUGH RTH JEDDAH) IRAN METEOROLOGICAL ORGANISATION, (THROUGH RTH JEDDAH) QATAR METEOROLOGICAL DEPARTMENT (THROUGH RTH JEDDAH)

TROPICAL CYCLONE ADVISORY NO. 16 FOR NORTH INDIAN OCEAN (THE BAY OF BENGAL AND ARABIAN SEA) VALID FOR NEXT 120 HOURS ISSUED AT 2230 UTC OF 25.05.2021 BASED ON 2100 UTC OF 25.05.2021.

SUB: THE VERY SEVERE CYCLONIC STORM 'YAAS' (PRONOUNCED AS 'YASS') OVER NORTHWEST BAY OF BENGAL- (CYCLONE WARNING FOR ODISHA - WEST BENGAL COASTS)

THE VERY SEVERE CYCLONIC STORM 'YAAS' (PRONOUNCED AS 'YASS') OVER NORTHWEST BAY OF BENGAL MOVED NORTH-NORTHWESTWARDS WITH A SPEED OF ABOUT 12 KMPH DURING PAST 6 HOURS AND LAY CENTRED AT 2100 UTC OF 25TH MAY, 2021 OVER NORTHWEST BAY OF BENGAL NEAR LATITUDE 20.4°N AND LONGITUDE 87.6°E, ABOUT 90 KM EAST OF PARADIP (42976), 140 KM SOUTH-SOUTHEAST OF BALASORE (42895), 130 KM SOUTH OF DIGHA (42901) AND 85 KM EAST-SOUTHEAST OF DHAMRA (ODISHA, INDIA).

IT IS VERY LIKELY TO MOVE NORTH-NORTHWESTWARDS TO REACH NEAR NORTH ODISHA COAST CLOSE TO DHAMRA PORT BY THE EARLY MORNING OF WEDNESDAY, THE 26TH MAY. IT IS VERY LIKELY TO CROSS NORTH ODISHA CLOSE TO NORTH OF DHAMRA AND SOUTH OF BALASORE, DURING NOON (0600-0800 UTC) OF WEDNESDAY, THE 26TH MAY AS A **VERY SEVERE CYCLONIC STORM**.

THE CYCLONE IS BEING TRACKED BY DOPPLER WEATHER RADAR AT PARADIP.

FORECAST TRACK AND INTENSITY ARE GIVEN IN THE FOLLOWING TABLE:

Date/Time(UTC)		Maximum sustained	Category of cyclonic	
	(Lat. ⁰N/ long. ºE		disturbance	
		wind speed (Kmph)		
25.05.21/2100	20.4/87.6	130-140 gusting to 155	Very Severe Cyclonic Storm	
26.05.21/0000	20.7/87.4	130-140 gusting to 155	Very Severe Cyclonic Storm	
26.05.21/0600	21.2/86.9	130-140 gusting to 155	Very Severe Cyclonic Storm	
26.05.21/1200	21.7/86.5	100-110 gusting to 120	Severe Cyclonic Storm	
26.05.21/1800	22.3 /86.0	70-80 gusting to 90	Cyclonic Storm	
27.05.21/0600	23.4/85.1	30-40 gusting to 50	Depression	

PROBABILITY OF CYCLOGENESIS (FORMATION OF DEPRESSION) NIL: 0%, LOW: 1-25%, FAIR: 26-50%, MODERATE: 51-75% AND HIGH: 76-100%

THE MAXIMUM SUSTAINED WIND SPEED IS 75 KNOTS GUSTING TO 85 KNOTS AROUND SYSTEM CENTRE. SEA CONDITION IS VERY HIGH TO PHENOMENAL. THE ESTIMATED CENTRAL PRESSURE IS 974 HPA. MAXIMUM WINDS ARE OBSERVED IN THE NORTHEAST & SOUTHEAST SECTOR WITH LARGE AREAL EXTENSION. GALE WINDS EXCEEDING 40 KNOTS HAVE COMMENCED ALONG & OFF NORTH ODISHA & ADJOINING WEST BENGAL COASTS.

AT 2100 UTC, A BUOY (23092) NEAR 17.5°N/89.1°E REPORTED MAXIMUM SUSTAINED WIND OF 270°/16 KTS, MEAN SEA LEVEL PRESSURE OF 995 HPA AND SEA SURFACE TEMPERATURE 28.2°C. ANOTHER BUOY (23093) NEAR 16.2°N/88.0°E REPORTED MAXIMUM SUSTAINED WIND OF 190°/17 KTS, MEAN SEA LEVEL PRESSURE OF 996 HPA AND SEA SURFACE TEMPERATURE 28.7°C.

AS PER SATELLITE IMAGERY BASED ON 2100 UTC OF THE 25TH MAY, THE REGULAR AND COMPACT OUTER SPIRAL BANDS ARE ENTERING COASTAL ODISHA AND WEST BENGAL LEADING TO RAINFALL OVER THE AREA. THE INTENSITY OF THE SYSTEM IS CHARACTERISED AS T 4.0 AND CDO PATTERN. BROKEN LOW AND MEDIUM CLOUDS WITH EMBEDDED INTENSE TO VERY INTENSE CONVECTION LIES OVER THE NORTHWEST AND ADJOINING WEST-CENTRAL BAY OF BENGAL BETWEEN LATITUDE 18.0°N & 21.5°N AND 85.0°E & 88.0°E . MINIMUM CLOUD TOP TEMPERATURE IS 93°C.

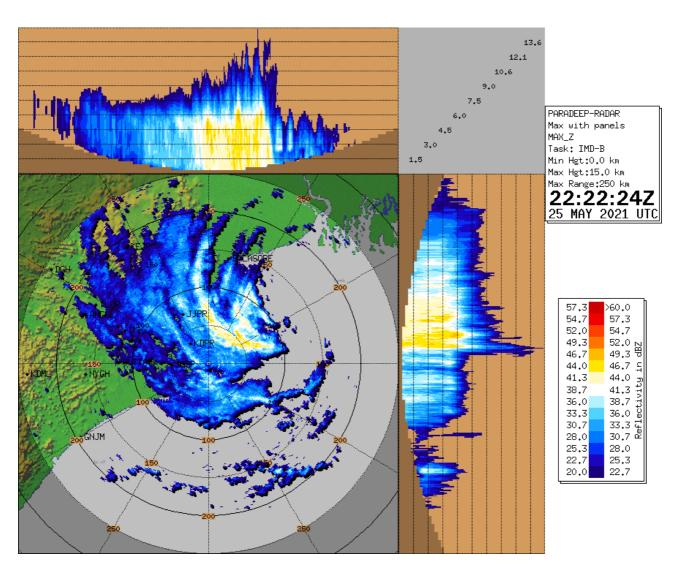
REMARKS:

THE TROPICAL CYCLONE HEAT POTENTIAL (TCHP) IS ABOUT 150 KJ/CM 2 OVER MAJOR PARTS OF BOB. IT IS SLIGHTLY DECREASING OVER EXTREME NORTH BOB AND ALONG & OFF ANDHRA, ODISHA, WEST BENGAL COASTS. SEA SURFACE TEMPERATURE (SST) IS AROUND 30-31 $^\circ$ C OVER MAJOR PARTS OF BOB.

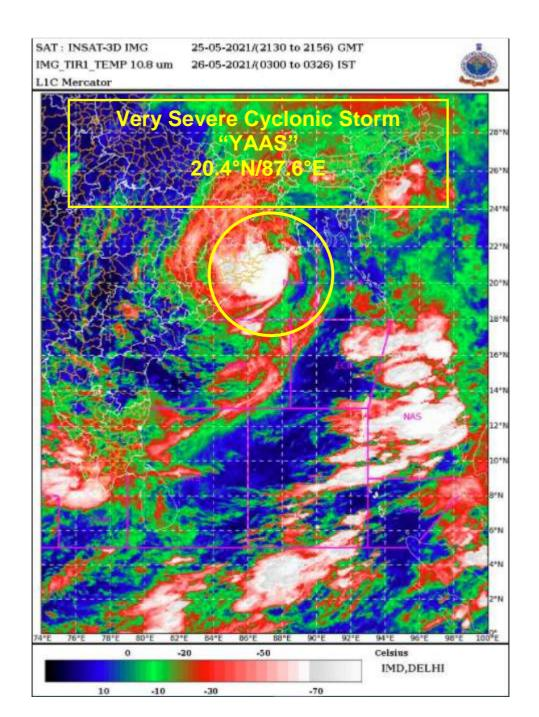
POSITIVE LOW LEVEL VORTICITY HAS DECREASED AND IS ABOUT 250 X10 6 S⁻¹ OVER THE SYSTEM CENTRE WITH VERTICAL EXTENSION UPTO 200 HPA LEVEL. LOW LEVEL CONVERGENCE IS ABOUT 20 X 10^{-5} S⁻¹ OVER THE SYSTEM CENTRE. THE POSITIVE UPPER LEVEL DIVERGENCE HAS ALSO DECREASED AND IS 10×10^{-5} S⁻¹ OVER THE SYSTEM CENTRE. STRONG POLEWARD AND EQUATORWARD OUTFLOW IS SEEN IN THE UPPER LEVEL. MODERATE TO HIGH VERTICAL WIND SHEAR (VWS) (20-25 KTS) IS PREVAILING OVER THE SYSYEM CENTRE. THE SPIRAL BAND OF THE SYSTEM LIES OVER LAND. THUS THE SYSTEM IS UNLIKELY TO INTENSIFY FURTHER. MOVING NORTH-NORTHWESTWARDS ALONG THE WESTERN PERIPHERY OF THE SUB TROPICAL RIDGE TO THE NORTHEAST OF SYSTEM CENTRE THE SYSTEM WILL MAKE LANDFALL CLOSE TO NORTH OF DHAMRA AND SOUTH OF BALASORE AROUND NOON (0600-0800 UTC OF 26^{TH} MAY). AFTER LANDFALL THE SYSTEM WILL WEAKEN GRADUALLY WHILE MOVING NORTHWESTWARDS ACROSS ODISHA TOWARDS JHARKHAND.

MOST OF THE NUMERICAL MODELS ARE INDICATING NORTH-NORTHWESTWARD MOVEMENT TOWARDS NORTH ODISHA COAST. CONSIDERING THE MODEL CONSENSUS, THE SYSTEM IS EXPECTED TO REACH NORTHWEST BAY OF BENGAL NEAR NORTH ODISHA AND WEST BENGAL COASTS CLOSE TO DHAMRA PORT BY 26TH MAY EARLY MORNING (0000 UTC OF 26^{TH}) AND CROSS COAST CLOSE TO NORTH OF DHAMRA & SOUTH OF BALASORE IN THE AFTERNOON OF 26^{TH} MAY.

(ANANDA KUMAR DAS) SCIENTIST-E, RSMC NEWDELHI

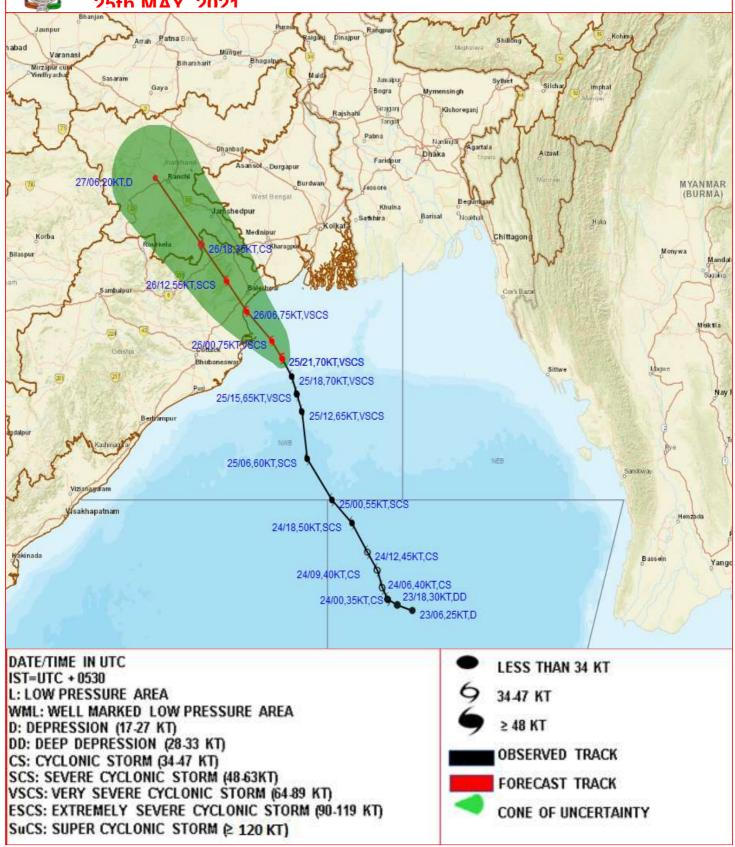


Latest imagery from Doppler Weather RADAR Paradip



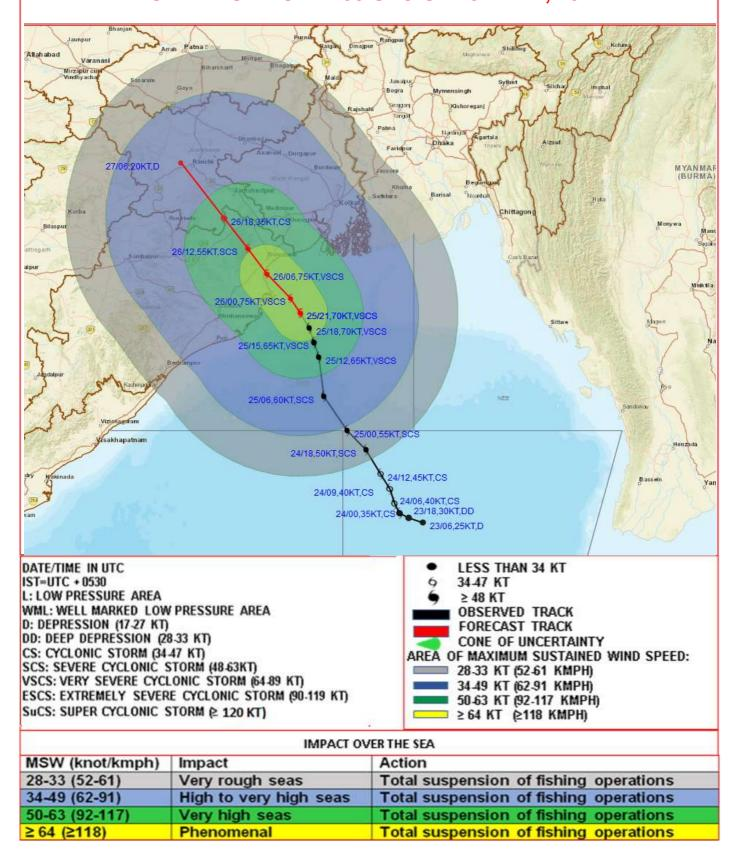


OBSERVED AND FORECAST TRACK ALONGWITH CONE OF **UNCERTAINITY OF VERY SEVERE CYCLONIC STORM "YAAS"** OVER NORTHWEST BAY OF BENGAL BASED ON 2100 UTC OF

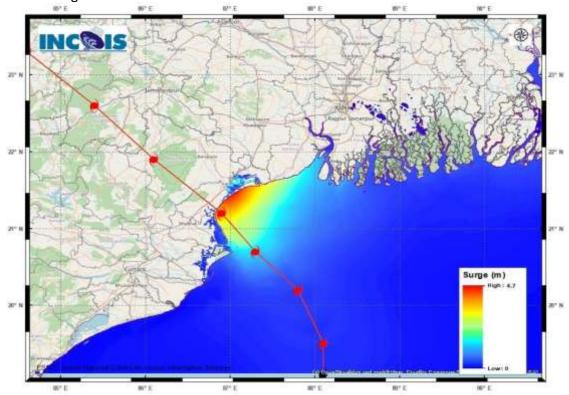




OBSERVED AND FORECAST TRACK ALONGWITH QUADRANT WIND DISTRIBUTION OF VERY SEVERE CYCLONIC STORM "YAAS" OVER NORTHWEST BAY OF BENGAL BASED ON 2100 UTC OF 25th MAY. 2021



Storm Surge Forecast around the time of Landfall:



MANDAL/TALUK	DISTRICT	STATE / UNION TERRITOR Y	NEAREST PLACEOF HABITATION	STORM SURGE (m)	EXPECTED INUNDATION EXTENT (km)
Baleshwar	Baleshwar	Odisha	Kumbhirgari	2.2-4.7	Upto 3.53
Bhadrak	Bhadrak	Odisha	Mohanpur	1.5-3.9	Upto 9.00
Jagatsinghpur	Jagatsinghapur	Odisha	Musadia	0.3-0.5	Upto 0.28
Kendraparha	Kendrapara	Odisha	Tikayat Nagar	0.2-1.7	Upto 5.47
Kanthi	Purba Medinipur	West Bengal	Safar Chata	0.5-2.9	Upto 1.50
Diamond Harbour	South 24 Parganas	West Bengal	Chakloknath	0.2-1.2	Upto 0.78
Basirhat	North 24 Parganas	West Bengal	Amlamethi	0.3-1.0	Upto 0.37
Tamluk	Purba Medinipur	West Bengal	Jamitta	0.3-1.3	Upto 0.42
Uluberiya	Haora	West Bengal	Denanchar OrphuliChar	0.3-0.5	Upto 0.42